144.69 ACRES HUTCHINSON & BON HOMME COUNTY LAND + ACREAGE - THURSDAY, FEBRUARY 22ND AT 11:00AM -

"We Sell The Earth And Everything On It!"

UC

AND FOUR GENERATIONS

2

NWNERS

LAND BROKERS, INC.

800.251.3111 | Marion, SD | WiemanAuction.com | Wieman Land & Auction Inc., 44628 SD HWY 44, Marion SD 57043

HUTCHINSON & BON HOMME COUNTY TILLABLE FARMLAND & ACREAGE WEST OF YANKTON, SD AT AUCTION

We will offer the following real estate at public auction at the River Rock Event Center at 2901 Broadway Ave. Yankton, SD or just north of the old JoDean's Restaurant on:

THURSDAY FEBRUARY 22ND 11:00 AM

TRACT #1 38.72 ACRES HUTCHINSON COUNTY FARMLAND

This tract is located ½ mile south of Meridian Corner (Jct. of US Hwy 81 & US Hwy 18)

It consists of 38.72 acres (+ / -) of unimproved farmland. The FSA Office reports that it has 37.82 acres tillable with a 68.2 soil productivity rating. The land is gently rolling and with a little work could be almost 100% tillable. The annual real estate taxes are \$682.30.

LEGAL: The NE ¼ of the SE ¼ of Section 11-97-56, Hutchinson County, South Dakota

TRACT # 2 39 ACRES BON HOMME COUNTY FARMLAND

This tract is located from Jct. of Hwy 46 & Hwy 25 south of Scotland, SD, go 1 mile south, 2 miles west & ½ north on the west side of the road.

It consists of 39 acres (+ / -) of unimproved farmland. The FSA Office indicates that it is all tillable with a powerful soil productivity rating of 81.6! This is a nearly level tract that is highly productive. The annual real estate taxes are \$761.38.

LEGAL: The NE ¼ of the SE ¼ of Section 1-95-59, Bon Homme County, South Dakota

TRACT # 3 20.40 ACRES BON HOMME COUNTY FARMLAND

This tract is located 1 ¼ miles west of Tabor SD on Hwy 50

This tract consists of 20.40 acres of unimproved farmland. The FSA Office indicates that it has 19.61 acres tillable with a soil productivity index rating of 82! This is a level tract of highly productive farmland. This would also be a good location for a new home or Business right along Hwy 50. The annual real estate taxes are \$471.10.

LEGAL: Albert A. Mudloff Jr. Tract # 4 in the SW ¼ less Road Right of Way in Section 15-94-58, Bon Homme County, South Dakota

TRACT # 4 38.37 ACRES UNIMPROVED BON HOMME COUNTY FARMLAND

This tract is located 1 mile west of Tabor SD on Hwy 50

This tract consists of 38.37 acres (+ / -) of unimproved farmland. The FSA Office reports that it is all tillable and has a soil productivity index rating of 82! This is a level tract of land with great access and lots of possibilities off Hwy 50. The annual real estate taxes are \$886.08.

LEGAL: The East 1040' of Albert A. Mudloff Jr. Tract # 1 (Part A) in the SW ¼ of Section 15-94-58, Bon Homme County, South Dakota

TRACT # 5 IMPROVED ACREAGE w/8.2 ACRES JUST 3 MILES WEST OF YANKTON!

This tract is located at 30938 436th Ave. Yankton, SD or from Walmart go 4 miles west on Hwy 50 & ½ mile south on 436th Ave.

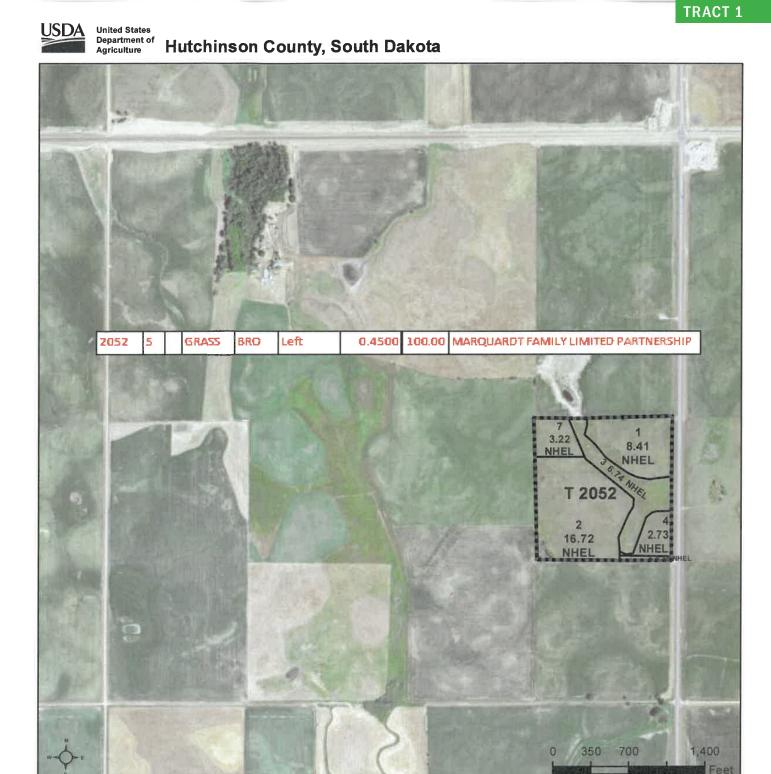
This tract consists of 8.36 acres with an older 1.5 story home, detached garage, and livestock barn. This is a great setup for horse and livestock enthusiasts and would also be an excellent location for a new home. The acreage has a fantastic location with the southern border adjacent to Hwy 314 and the northern border just a ½ mile off Hwy 50. Come take a look! The possibilities are endless! The annual real estate taxes are \$1,750.34.

To view the property: Ryan Wieman 605-366-3369 or Justin Cap 605-760-1086 for a private showing. **LEGAL:** Lots 1, 2, & 3, Ranch 1, Ranch Estates, Yankton County, South Dakota

AUCTION TERMS: Cash sale with 10% nonrefundable downpayment the day of sale and the balance on April 5, 2024. A Warranty Deed or Trustee's Deed will be provided. Closing Fee and Owner's Title Insurance will be split 50/50 between buyer and seller. Seller will pay all the 2023 RE taxes due in 2024. Full possession granted upon final settlement. Buyers will get to farm the land for the 2024 crop year! All property sold in AS-IS Condition and subject to confirmation by the owners. For more information and buyer's info packet, visit our website at <u>www.wiemanauction.com</u> or call 800-251-3111 and our office will send one to you.

MARQUARDT FAMILY, OWNERS

Wieman Land & Auction Co., Inc. Marion SD 800-251-3111 www.wiemanauction.com Girard Auction & Land Brokers, Inc. Wakonda, SD 605-267-2421 www.girardauction.com



Common Land Unit

PLSS

- Cropland
 - Tract Boundary
- Wetland Determination Identifiers
 - Restricted Use
- ∇ Limited Restrictions
- Exempt from Conservation
- **Compliance Provisions**

Unless otherwise noted. crops listed below are: Non-irrigated Producer initial Intended for Grain Corn = Yellow Date Soybeans = Common Wheat - HRS or HRW Sunflowers = Oil or Non

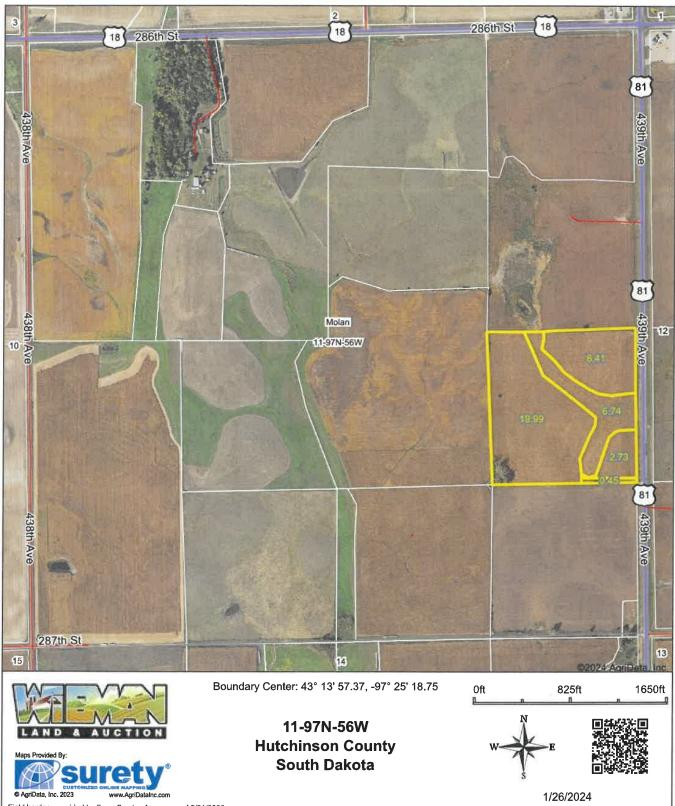
2023 Program Year Map Created March 22, 2023

Farm 6505

11-97N-56W-Hutchinson

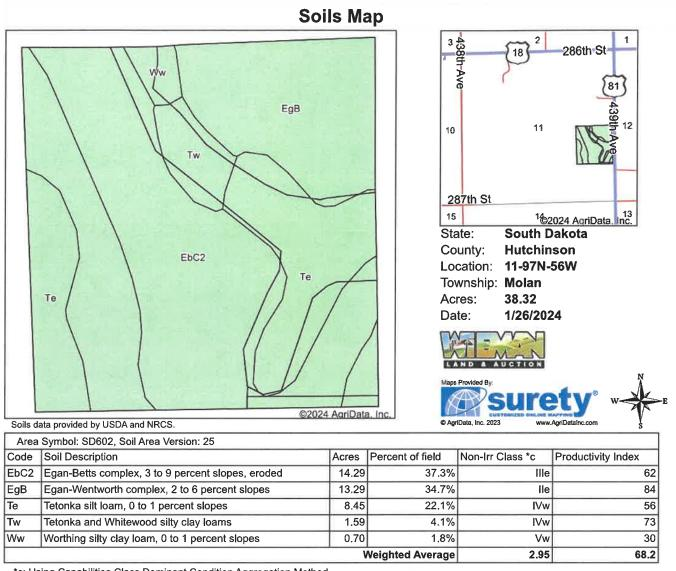
United States Department of Agriculture (USDA) Farm Service Agency (FSA) maps are for FSA Program administration only. This map does not represent a legal survey or reflect actual ownership; rather it depicts the information provided directly from the producer and/or National Agricultural Imagery Program (NAIP) imagery. The producer accepts the data 'as is' and assumes all risks associated with its use. USDA-FSA assumes no responsibility for actual or consequential damage incurred as a result of any user's reliance on this data outside FSA Programs. Wetland identifiers do not represent the size, shape, or specific determination of the area. Refer to your original determination (CPA-026 and attached maps) for exact boundaries and determinations or contact USDA Natural Resources Conservation Service (NRCS).

Aerial Map



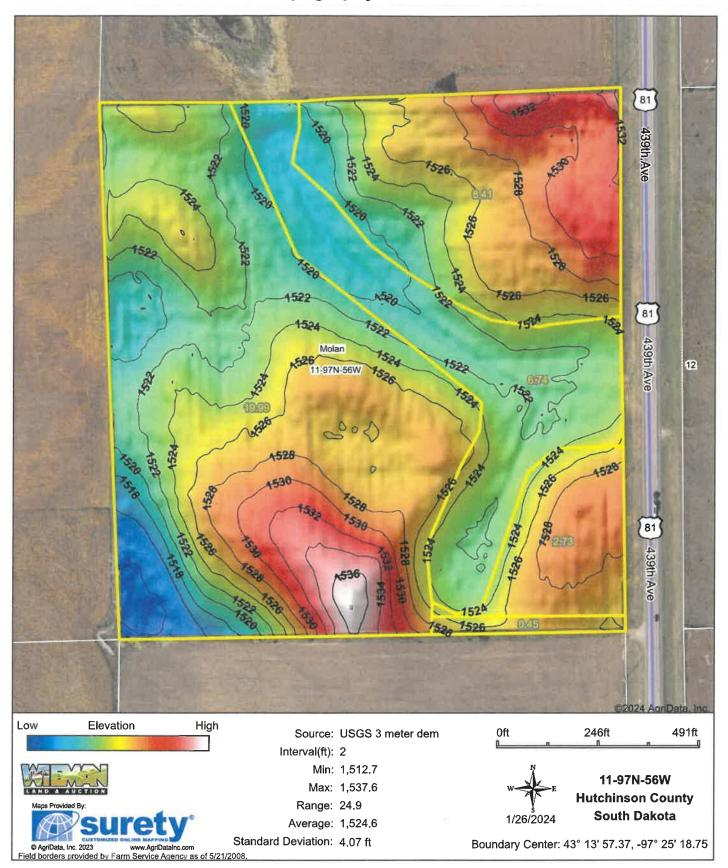
Field borders provided by Farm Service Agency as of 5/21/2008.

TRACT 1

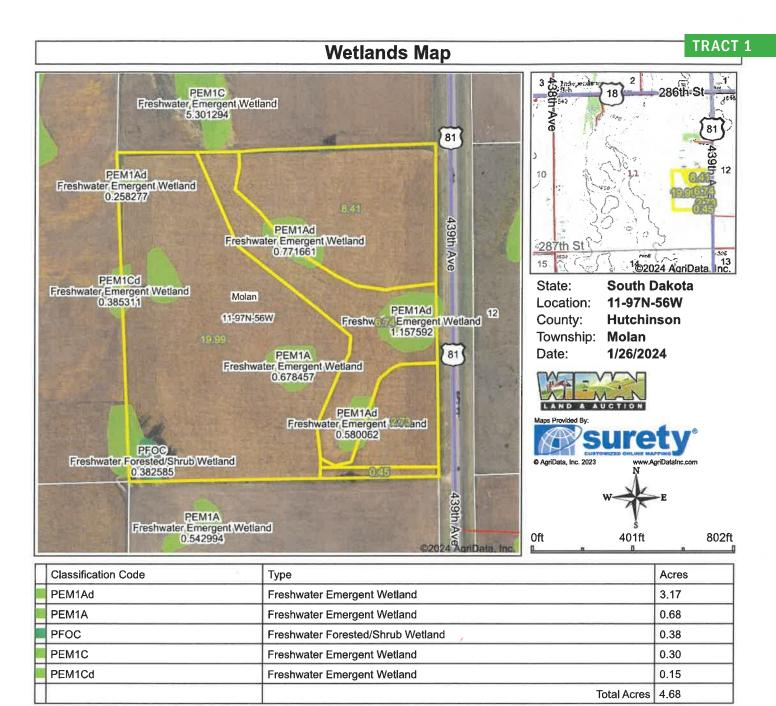


*c: Using Capabilities Class Dominant Condition Aggregation Method

Topography Hillshade



 S_{ij}



Data Source: National Wetlands Inventory website. U.S. DoI, Fish and Wildlife Service, Washington, D.C. http://www.fws.gov/wetlands/

SOUTH DAKOTA

HUTCHINSON

TRACT 1 z

See Page 2 for non-discriminatory Statements.



A United States Department of Agriculture Farm Service Agency

FARM : 6505 Prepared : 9/7/23 1:13 PM CST Crop Year : 2023

Abbreviated 156 Farm Record

Operator Name	: MR JASON SCOTT FISCHER
CRP Contract Number(s)	: None
Recon ID	: None
Transferred From	: None
ARCPLC G/I/F Eligibility	: Eligible
	Farm Land Data

Fami Laiu Data									
Farmland	Cropland	DCP Cropland	WBP	EWP	WRP	GRP	Sugarcane	Farm Status	Number Of Tracts
38.27	38.27	38.27	0.00	0.00	0.00	0.00	0.0	Active	1
State Conservation	Other Conservation	Effective DCP	Cropland	Double	Cropped	CRP	MPL	DCP Ag.Rel. Activity	SOD
0.00	0.00	38.27		0.	00	0.00	0.00	0.00	0.00

	Crop Election Choice						
ARC Individual	ARC County	Price Loss Coverage					
None	CORN	None					

DCP Crop Data						
Crop Name	Base Acres	CCC-505 CRP Reduction Acres	PLC Yield	HIP		
Corn	6.80	0.00	63	0		
TOTAL	6.80	0.00				

NOTES

Tract Number	: 2052
Description	: KK10R/ NESE 11-97-56
FSA Physical Location	: SOUTH DAKOTA/HUTCHINSON
ANSI Physical Location	: SOUTH DAKOTA/HUTCHINSON
BIA Unit Range Number	:
HEL Status	: NHEL: No agricultural commodity planted on undetermined fields
Wetland Status	: Wetland determinations not complete
WL Violations	: None
Owners	: MARQUARDT FAMILY LIMITED PARTNERSHIP
Other Producers	: None
Recon ID	: None

Tract Land Data							
Farm Land	Cropland	DCP Cropland	WBP	EWP	WRP	GRP	Sugarcane
38.27	38.27	38.27	0.00	0.00	0.00	0.00	0.0
State Conservation	Other Conservation	Effective DCP Cropland	Double Cropped	CRP	MPL	DCP Ag. Rel Activity	SOD
0.00	0.00	38.27	0.00	0.00	0.00	0.00	0.00

. ..

_

Form: FSA-156EZ



United States Department of Agriculture Farm Service Agency

FARM : 6505

Prepared : 9/7/23

7/22

Crop Year: 2023

TRACT 1

. .

Abbreviated 156 Farm Record

Tract 2052 Continued ...

	DC	P Crop Data	
Crop Name	Base Acres	CCC-505 CRP Reduction Acres	PLC Yield
Corn	6.80	0.00	63
TOTAL	6.80	0.00	
		NOTES	


In accordance with Federal civil rights law and U.S. Department of Agriculture (USDA) civil rights regulations and policies, the USDA, its Agencies, offices, and employees, and institutions participating in or administering USDA programs are prohibited from discriminating based on race, color, national origin, religion, sex, gender identity (including gender expression), sexual orientation, disability, age, marital status, family/parental status, income derived from a public assistance program, political beliefs, or reprisal or retaliation for prior civil rights activity, in any program or activity conducted or funded by USDA (not all bases apply to all programs). Remedies and complaint filing deadlines vary by program or incident.

Persons with disabilities who require alternative means of communication for program information (e.g., Braille, large print, audiotape, American Sign Language, etc.) should contact the responsible Agency or USDA's TARGET Center at (202) 720-2600 (voice and TTY) or contact USDA through the Federal Relay Service at (800) 877-8339. Additionally, program information may be made available in languages other than English.

To file a program discrimination complaint, complete the USDA Program Discrimination Complaint Form, AD-3027, found online at http://www.ascr.usda.gov/complaint_filing_cust.html and at any USDA office or write a letter addressed to USDA and provide in the letter all of the information requested in the form. To request a copy of the complaint form, call (866) 632-9992. Submit your completed form or letter to USDA by: (1) mail: U.S. Department of Agriculture Office of the Assistant Secretary for Civil Rights 1400 Independence Avenue, SW Washington, D.C. 20250-9410; (2) fax: (202) 690-7442; or (3) e-mail: program.intake@usda.gov. USDA is an equal opportunity provider, employer, and lender.

United States 2 Department of TRACT griculture

Bon Homme County, South Dakota



Common Land Unit

Cropland Tract Boundary

Wetland Determination Identifiers

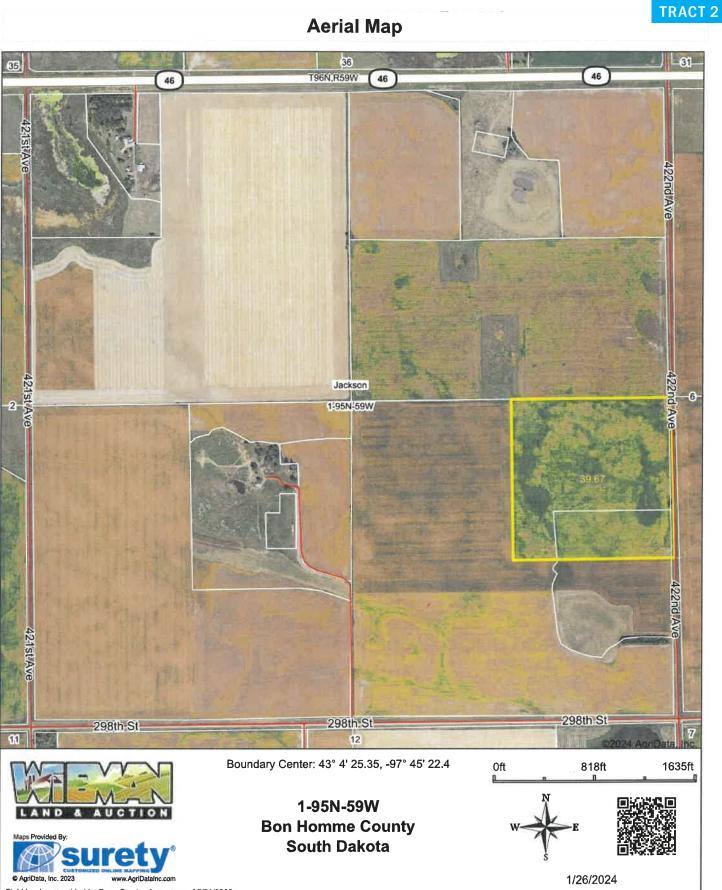
- Restricted Use 8
- ∇ Limited Restrictions
- Exempt from Conservation
- **Compliance Provisions**

2023 Program Year Map Created February 15, 2023

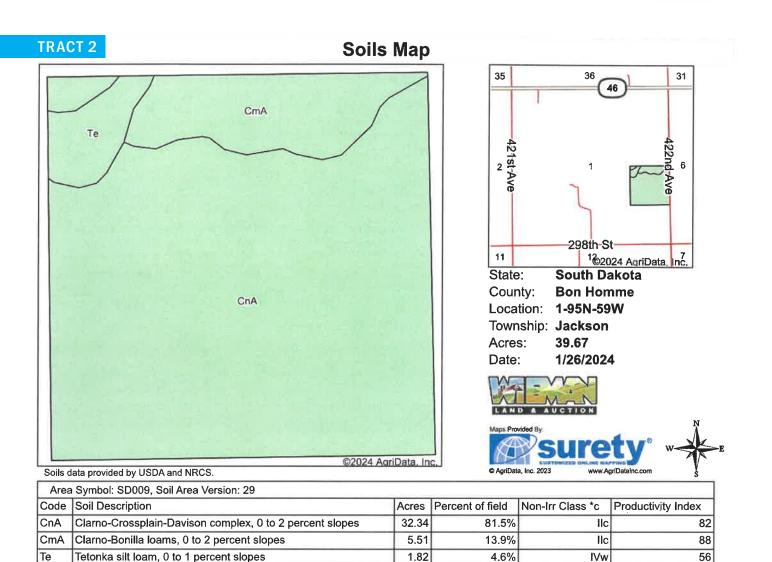
Farm 7317

1-95N-59W

United States Department of Agriculture (USDA) Farm Service Agency (FSA) maps are for FSA Program administration only. This map does not represent a legal survey or reflect actual ownership; rather it depicts the information provided directly from the producer and/or National Agricultural Imagery Program (NAIP) imagery. The producer accepts the data 'as is' and assumes all risks associated with its use. USDA-FSA assumes no responsibility for actual or consequential damage incurred as a result of any user's reliance on this data outside FSA programs. Wetland identifiers do not represent the size, shape, or specific determination of the area. Refer to your original determination (CPA-026 and attached maps) for exact boundaries and determinations or contact USDA Natural Resources Conservation Service (NRCS).



Field borders provided by Farm Service Agency as of 5/21/2008.



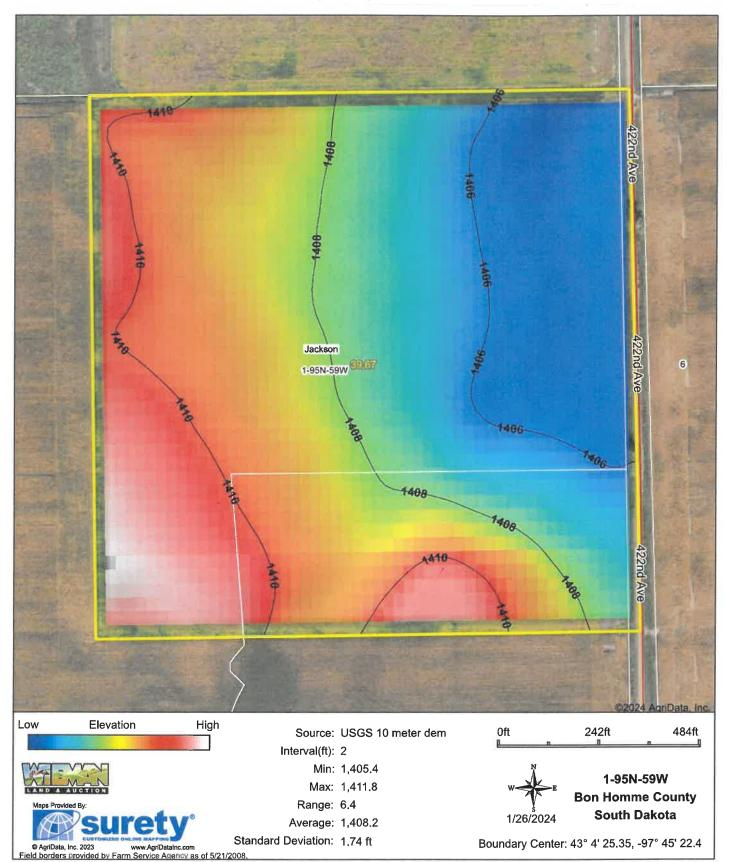
2.09

Weighted Average

81.6

*c: Using Capabilitie	s Class I	Dominant	Condition	Aggregation Meth	od

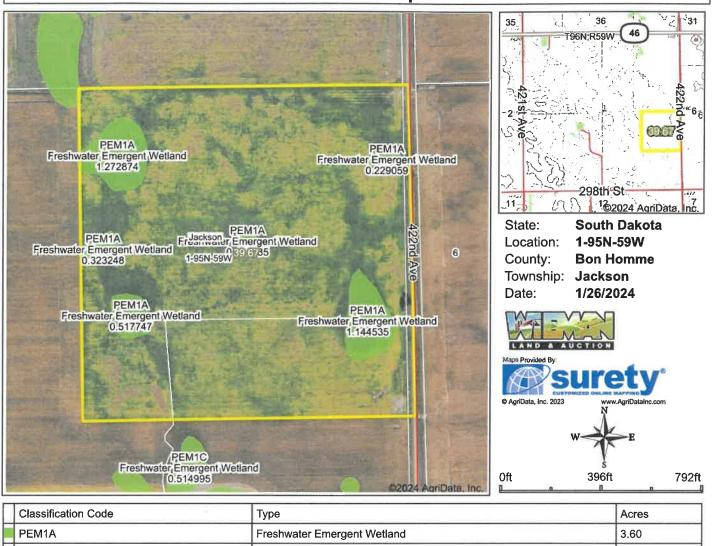
Topography Hillshade



TRACT 2

PEM1C

Wetlands Map



Freshwater Emergent Wetland

0.01

3.61

Total Acres

Data Source: National Wetlands Inventory website. U.S. DoI, Fish and Wildlife Service, Washington, D.C. http://www.fws.gov/wetlands/

SOUTH-DAKOTA

BON HOMME

STRUCTURE STRUCTURE

Form: FSA-156EZ



United States Department of Agriculture Farm Service Agency

FARM : 7317 Prepared : 2/15/23 TRACT 2 Crop Year : 2023

See Page 2 for non-discriminatory Statements.

Abbre	eviated	156	Farm	Record	

Operator Name	: RALPH JOHN MARQUARDT
CRP Contract Number(s)	: None
Recon ID	: 46-009-2023-79
Transferred From	: None
ARCPLC G/I/F Eligibility	: Eligible

Farmland	Cropland	DCP Cropland	WBP	EWP	WRP	GRP	Sugarcane	Farm Status	Number O Tracts
38.85	38.85	38.85	0.00	0.00	0.00	0.00	0.0	Pending	1
State Conservation	Other Conservation	Effective DCP (Cropland	Double	Cropped	CRP	MPL	DCP Ag.Rel. Activity	SOD
0.00	0.00	38.85	8	0.	00	0.00	0.00	0.00	0.00

	Crop Election Choice	
ARC Individual	ARC County	Price Loss Coverage
None	WHEAT, CORN, SORGH, SOYEN	None

		DCP Grop Data		
Crop Name	Base Acres	CCC-505 CRP Reduction Acres	PLC Yield	HIP
Wheat	1.16	0.00	52	
Com	17.36	0.00	153	0
Soybeans	15.04	0.00	43	0
TOTAL	33.56	0.00		

-1

NOTES

. 12774
: NE4SE4 1-95-59
: SOUTH DAKOTA/BON HOMME
: SOUTH DAKOTA/BON HOMME
:
: NHEL: No agricultural commodity planted on undetermined fields
: Tract contains a wetland or farmed wetland
: None
: RALPH JOHN MARQUARDT, LUCILLE MAY MARQUARDT
: None
: 46-009-2023-12

arm Land	Cropland	DCP Cropland	WBP	EWP	WRP	GRP	Sugarcane
38.85	38.85	38.85	0.00	0.00	0.00	0.00	0.0





United States Department of Agriculture Farm Service Agency

FARM : 7317 Prepared : 2/15/23 11:31 AM CST

Abbreviated 156 Farm Record

Crop Year: 2023

State Conservation	Other Conservation	Effective DCP Cropland	Double Cropped	CRP	MPL	DCP Ag. Rel Activity	SOD
0.00	0.00	38.85	0.00	0.00	0.00	0.00	0.00

	DCP Ci	op Data	
Crop Name	Base Acres	CCC-505 CRP Reduction Acres	PLC Yield
Wheat	1.16	0.00	52
Corn	17.36	0.00	153
Soybeans	15.04	0.00	43
TOTAL	33.56	0.00	

NOTES

In accordance with Federal civil rights law and U.S. Department of Agriculture (USDA) civil rights regulations and policies, the USDA, its Agencies, offices, and employees, and institutions participating in or administering USDA programs are prohibited from discriminating based on race, color, national origin, religion, sex, gender identity (including gender expression), sexual orientation, disability, age, marital status, family/parental status, income derived from a public assistance program, political beliefs, or reprisal or retaliation for prior civil rights activity, in any program or activity conducted or funded by USDA (not all bases apply to all programs). Remedies and complaint filing deadlines vary by program or incident.

Persons with disabilities who require alternative means of communication for program information (e.g., Braille, large print, audiotape, American Sign Language, etc.) should contact the responsible Agency or USDA's TARGET Center at (202) 720-2600 (voice and TTY) or contact USDA through the Federal Relay Service at (800) 877-8339. Additionally, program information may be made available in languages other than English.

To file a program discrimination completint, complete the USDA Program Discrimination Complaint Form, AD-3027, found online at http://www.ascr.usda.gov/complaint filing wttp://www.ascr.usda.gov/complaint filing http://www.ascr.usda.gov/complaint filing wttp://www.ascr.usda.gov/complaint filing wttp://www.ascr.usda.gov/complaint filing wttp://www.ascr.usda.gov/complaint filing <a href=



United States Department of Agriculture Bon Homme County, South Dakota

12305 19.61 NHEL 1,180 295 590 0 Feet

Common Land Unit PLSS

- Cropland
- Tract Boundary
- Wetland Determination Identifiers
 - Restricted Use
- V Limited Restrictions
- Exempt from Conservation
- Compliance Provisions

Unless otherwise noted, crops listed below are: Non-irrigated Intended for Grain Producer initial ______ Corn = Yellow Date ______ Soybeans = Common Wheat - HRS or HRW Sunflowers = Oil or Non 2023 Program Year Map Created May 10, 2023

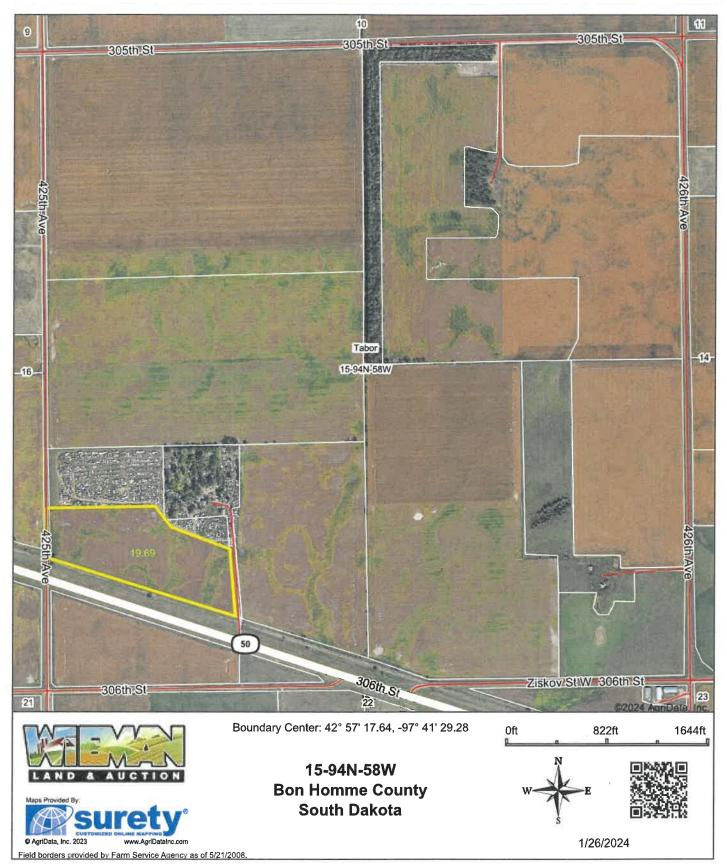
Farm 6750

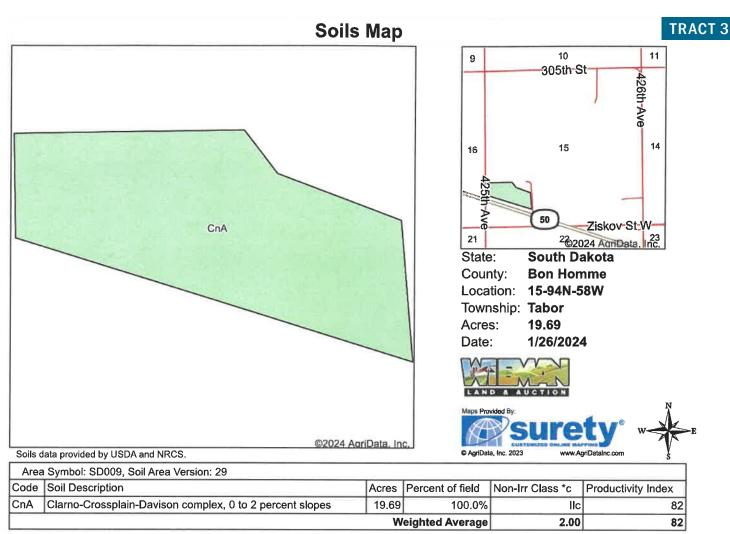
TRACT 3

15-94N-58W-Bon Homme

United States Department of Agriculture (USDA) Farm Service Agency (FSA) maps are for FSA Program administration only. This map does not represent a legal survey or reflect actual ownership; rather it depicts the information provided directly from the producer and/or National Agricultural Imagery Program (NAIP) imagery. The producer accepts the data 'as is' and assumes all risks associated with its use. USDA-FSA assumes no responsibility for actual or consequential damage incurred as a result of any user's reliance on this data outside FSA Programs. Wetland identifiers do not represent the size, shape, or specific determination of the area. Refer to your original determination (CPA-026 and attached maps) for exact boundaries and determinations or contact USDA Natural Resources Conservation Service (NRCS).

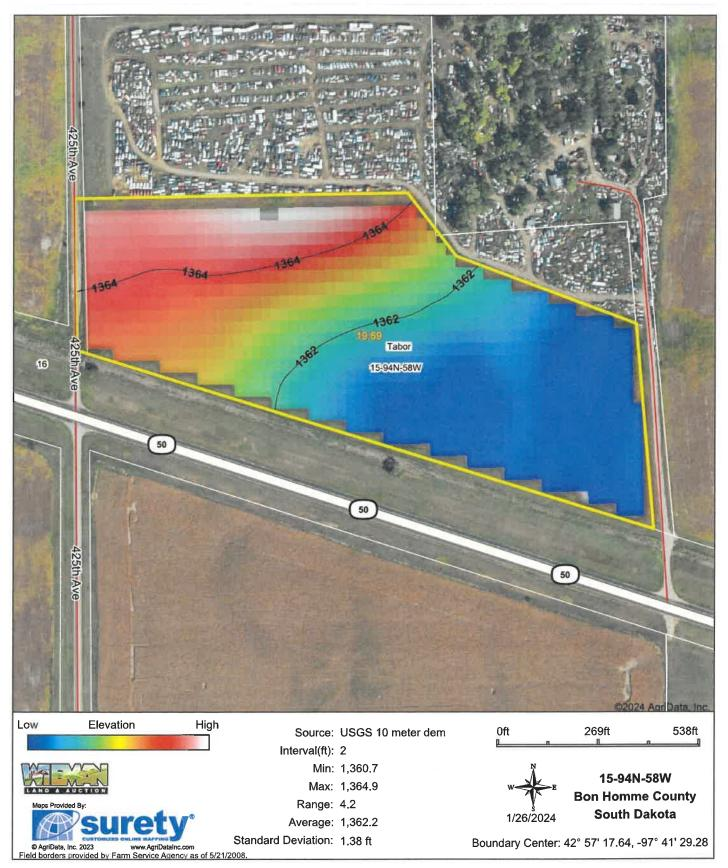
Aerial Map

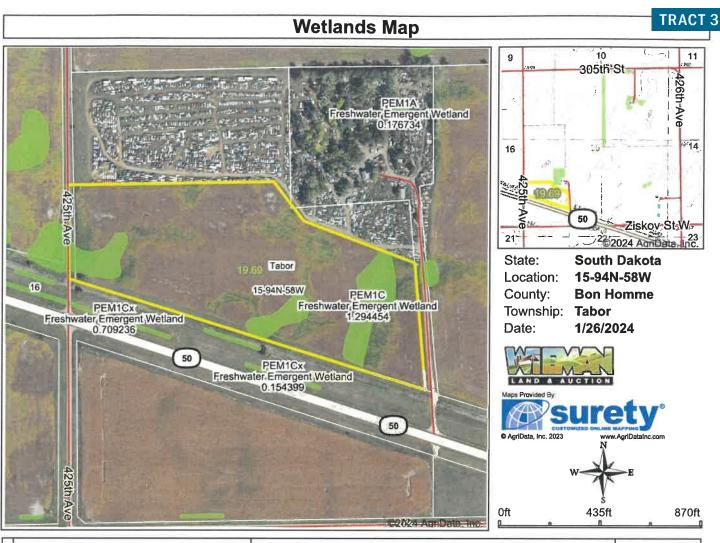




*c: Using Capabilities Class Dominant Condition Aggregation Method

Topography Hillshade





	Classification Code	Туре	Acres
ļ,	PEM1C	Freshwater Emergent Wetland	2.63
		Total Acres	2.63

Data Source: National Wetlands Inventory website. U.S. DoI, Fish and Wildlife Service, Washington, D.C. http://www.fws.gov/wetlands/

Field borders provided by Farm Service Agency as of 5/21/2008.

SOUTH DAKOTA

BON HOMME



See Page 2 for non-discriminatory Statements.



United States Department of Agriculture Farm Service Agency
 FARM :
 6750

 Prepared :
 9/7/23
 1:03 PM
 CST

 Crop Year :
 2023
 1000
 1000
 1000
 1000
 1000
 1000
 1000
 1000
 1000
 1000
 1000
 1000
 1000
 1000
 1000
 1000
 1000
 1000
 1000
 1000
 1000
 1000
 1000
 1000
 1000
 1000
 1000
 1000
 1000
 1000
 1000
 1000
 1000
 1000
 1000
 1000
 1000
 1000
 1000
 1000
 1000
 1000
 1000
 1000
 1000
 1000
 1000
 1000
 1000
 1000
 1000
 1000
 1000
 1000
 1000
 1000
 1000
 1000
 1000
 1000
 1000
 1000
 1000
 1000
 1000
 1000
 1000
 1000
 1000
 1000
 1000
 1000
 1000
 1000
 1000
 1000
 1000
 1000
 1000
 1000
 1000
 1000</th

Abbreviated 156 Farm Record

Operator Name	: JOE CAP
CRP Contract Number(s)	: None
Recon ID	: 46-009-2016-99
Transferred From	: None
ARCPLC G/I/F Eligibility	: Ineligible - Complete G/I/F History

		1	F	arm Land D	ata				
Farmland	Cropland	DCP Cropland	WBP	EWP	WRP	GRP	Sugarcane	Farm Status	Number Of Tracts
19.61	19.61	19.61	0.00	0.00	0.00	0.00	0.0	Active	1
State Conservation	Other Conservation	Effective DCP	Cropland	Double	Cropped	CRP	MPL	DCP Ag.Rel. Activity	SOD
0.00	0.00	19.61		0.	00	0.00	0.00	0.00	0.00

	Crop Election Choice				
ARC Individual	ARC County	Price Loss Coverage			
None	None	None			
ARC Individual - Default	ARC County - Default	Price Loss Coverage - Default			
None	CORN, SOYBN	None			

DCP Crop Data				
Crop Name	Base Acres	CCC-505 CRP Reduction Acres	PLC Yield	HIP
Corn	5.02	0.00	69	
Soybeans	3.45	0.00	25	
TOTAL	8.47	0.00		

NOTES	

Tract Number	: 12305
Description	: Albert A Mudloff Jr T4 in SW4 15-94-58
FSA Physical Location	: SOUTH DAKOTA/BON HOMME
ANSI Physical Location	: SOUTH DAKOTA/BON HOMME
BIA Unit Range Number	:
HEL Status	: NHEL: No agricultural commodity planted on undetermined fields
Wetland Status	: Tract contains a wetland or farmed wetland
WL Violations	: None
Owners	: RALPH JOHN MARQUARDT, LUCILLE MAY MARQUARDT
Other Producers	: None
Recon ID	: 46-009-2016-96

Tract Land Data								
Farm Land	Cropland	DCP Cropland	WBP	EWP	WRP	GRP	Sugarcane	
19.61	19.61	19.61	0.00	0.00	0.00	0.00	0.0	

Form: FSA-156EZ



United States Department of Agriculture Farm Service Agency FARM : 6750

Crop Year: 2023

Prepared : 9/7/23

1:03 PM CST TRACT 3

Abbreviated 156 Farm Record

ſ	State Other Ef		Effective DCP Cropland	Double Cropped CRP		MPL	DCP Ag. Rel Activity	SOD	
ſ	0.00	0.00	19.61	0.00	0.00	0.00	0.00	0.00	

DCP Crop Data							
Crop Name	Base Acres	CCC-505 CRP Reduction Acres	PLC Yield				
Corn	5.02	0.00	69				
Soybeans	3.45	0.00	25				
TOTAL	8.47	0.00					

NOTES	

In accordance with Federal civil rights law and U.S. Department of Agriculture (USDA) civil rights regulations and policies, the USDA, its Agencies, offices, and employees, and institutions participating in or administering USDA programs are prohibited from discriminating based on race, color, national origin, religion, sex, gender identity (including gender expression), sexual orientation, disability, age, marital status, family/parental status, income derived from a public assistance program, political beliefs, or reprisal or retaliation for prior civil rights activity, in any program or activity conducted or funded by USDA (not all bases apply to all programs). Remedies and complaint filing deadlines vary by program or incident.

Persons with disabilities who require alternative means of communication for program information (e.g., Braille, large print, audiotape, American Sign Language, etc.) should contact the responsible Agency or USDA's TARGET Center at (202) 720-2600 (voice and TTY) or contact USDA through the Federal Relay Service at (800) 877-8339. Additionally, program information may be made available in languages other than English.

To file a program discrimination complaint, complete the USDA Program Discrimination Complaint Form, AD-3027, found online at http://www.ascr.usda.gov/complaint_filing_cust.html and at any USDA office or write a letter addressed to USDA and provide in the letter all of the information requested in the form. To request a copy of the complaint form, call (866) 632-9992. Submit your completed form or letter to USDA by: (1) mail: U.S. Department of Agriculture Office of the Assistant Secretary for Civil Rights 1400 Independence Avenue, SW Washington, D.C. 20250-9410; (2) fax: (202) 690-7442; or (3) e-mail: program.intake@usda.gov.

USDA **United States** Department of **Bon Homme County, South Dakota TRACT 4** ulture



Map Created May 10, 2023

Farm 6749

Restricted Use

Wetland Determination Identifiers

 ∇ Limited Restrictions

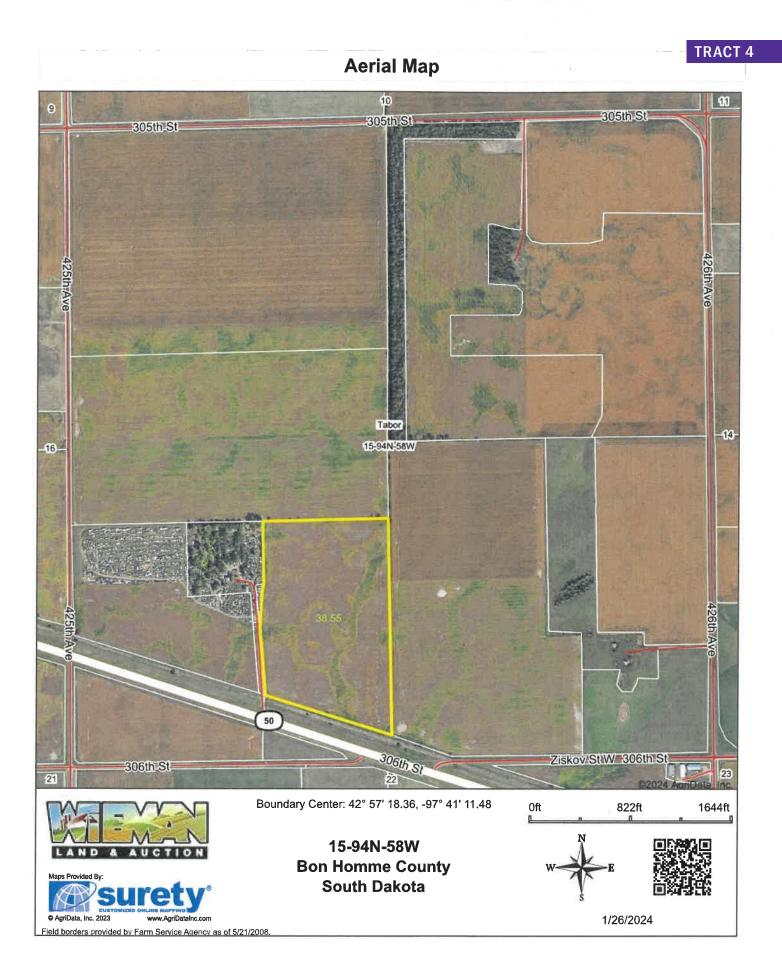
Tract Boundary

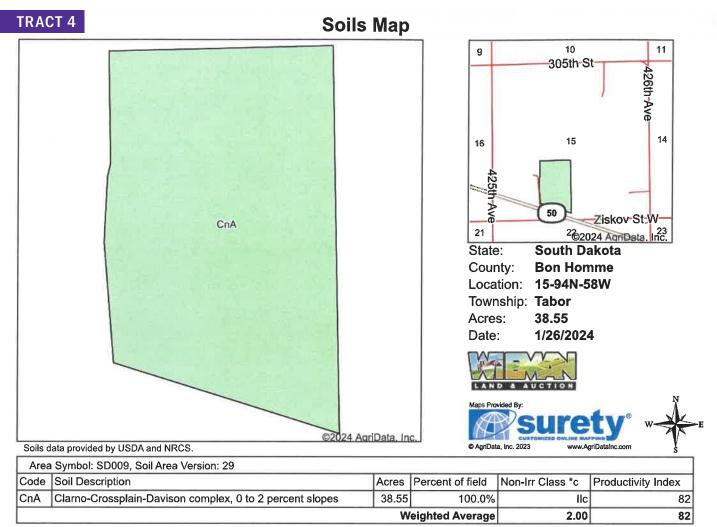
- Exempt from Conservation
- **Compliance Provisions**

Non-irrigated Intended for Grain Producer initial Corn = Yellow Soybeans = Common Date Wheat - HRS or HRW Sunflowers = Oil or Non

15-94N-58W-Bon Homme

United States Department of Agriculture (USDA) Farm Service Agency (FSA) maps are for FSA Program administration only. This map does not represent a legal survey or reflect actual ownership; rather it depicts the information provided directly from the producer and/or National Agricultural Imagery Program (NAIP) imagery. The producer accepts the data 'as is' and assumes all risks associated with its use. USDA-FSA assumes no responsibility for actual or consequential damage incurred as a result of any user's reliance on this data outside FSA Programs. Wetland identifiers do not represent the size, shape, or specific determination of the area. Refer to your original determination (CPA-026 and attached maps) for exact boundaries and determinations or contact USDA Natural Resources Conservation Service (NRCS).

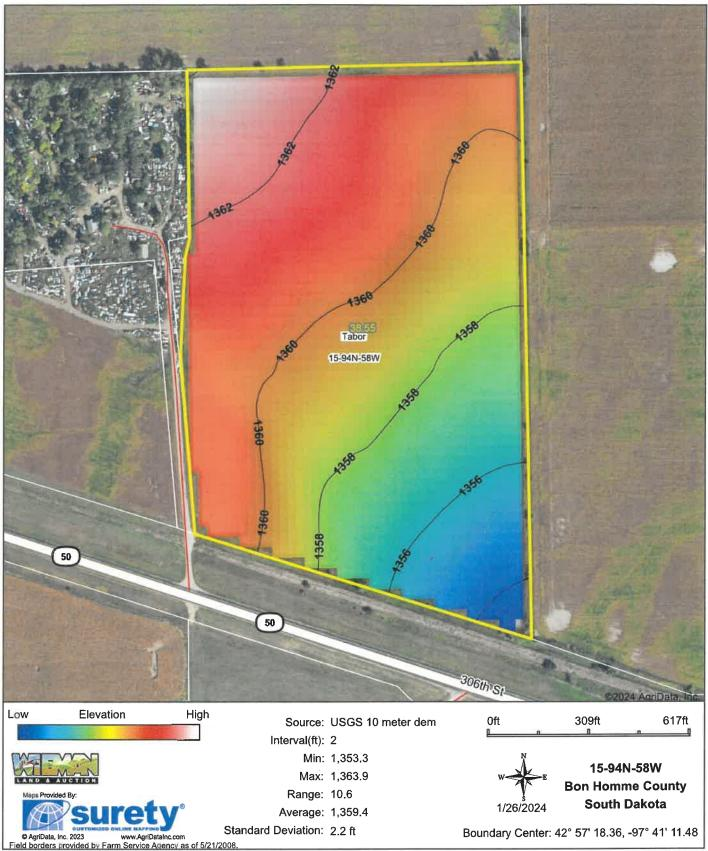




*c: Using Capabilities Class Dominant Condition Aggregation Method

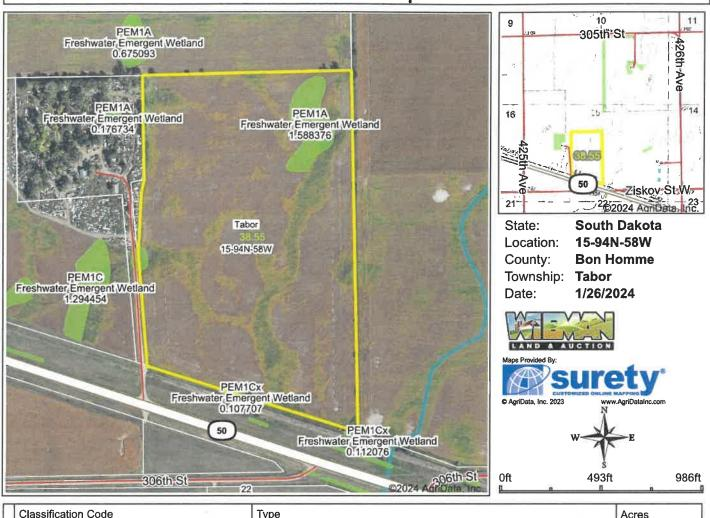
Topography Hillshade

TRACT 4



TRACT 4

Wetlands Map



	Cidasification Code	Type	Acres
	PEM1A	Freshwater Emergent Wetland	1.69
	PEM1Cx	Freshwater Emergent Wetland	0.00
ſ		Total Acres	1.69

Data Source: National Wetlands Inventory website. U.S. DoI, Fish and Wildlife Service, Washington, D.C. http://www.fws.gov/wetlands/

SOUTH DAKOTA BON HOMME

Form: FSA-156EZ

See Page 2 for non-discriminatory Statements.



United States Department of Agriculture Farm Service Agency
 FARM :
 6749

 Prepared :
 9/7/23
 1:04 PM
 CST

 Crop Year :
 2023
 TRACT 4

Abbreviated 156 Farm Record

Operator Name	: JOE CAP
CRP Contract Number(s)	: None
Recon ID	: 46-009-2016-99
Transferred From	: None
ARCPLC G/I/F Eligibility	: Eligible

	Farm Land Data									
Farmland	Cropland	DCP Cropland	WBP	EWP	WRP	GRP	Sugarcane	Farm Status	Number Of Tracts	
38.84	38.84	38.84	0.00	0.00	0.00	0.00	0.0	Active	1	
State Conservation	Other Conservation	Effective DCP Cropland		Cropland Double Cropped		CRP	MPL	DCP Ag.Rel. Activity	SOD	
0.00	0.00	38.84		0.	00	0.00	0.00	0.00	0.00	

Crop Election Choice						
ARC Individual	ARC County	Price Loss Coverage				
None	WHEAT, CORN, SOYBN	None				

DCP Crop Data								
Crop Name	Base Acres	CCC-505 CRP Reduction Acres	PLC Yield	HIP				
Wheat	0.74	0.00	50					
Corn	16.92	0.00	143	0				
Soybeans	13.85	0.00	44	0				
TOTAL	31.51	0.00						

NOTES

Tract Number	: 11548
Description	: E 1040' of Albert A Mudloff Jr Trt 1 SW 4 15-94-58
FSA Physical Location	: SOUTH DAKOTA/BON HOMME
ANSI Physical Location	: SOUTH DAKOTA/BON HOMME
BIA Unit Range Number	:
HEL Status	: NHEL: No agricultural commodity planted on undetermined fields
Wetland Status	: Tract contains a wetland or farmed wetland
WL Violations	: None
Owners	: JASON JAY MARQUARDT, MR DOUGLAS JAMES MARQUARDT
Other Producers	: None
Recon ID	: 46-009-2008-85

	Tract Land Data								
Farm Land	Cropland	DCP Cropland WBP EWP	WRP	GRP	Sugarcane				
38.84	38.84	38.84	0.00	0.00	0.00	0.00	0.0		





Abbreviated 156 Farm Record

Tract 11548 Continued

State Conservation	Other Conservation	Effective DCP Cropland	Double Cropped	CRP	MPL	DCP Ag. Rel Activity	SOD
0.00	0.00	38.84	0.00	0.00	0.00	0.00	0.00

DCP Crop Data							
Crop Name	Base Acres	CCC-505 CRP Reduction Acres	PLC Yield				
Wheat	0.74	0.00	50				
Corn	16.92	0.00	143				
Soybeans	13.85	0.00	44				
TOTAL	31.51	0.00					

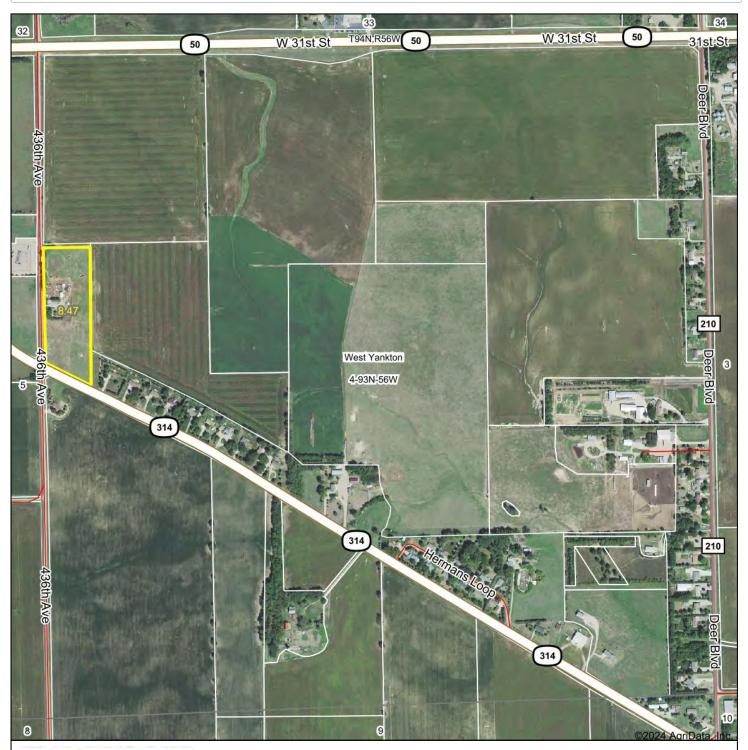
NOTES

In accordance with Federal civil rights law and U.S. Department of Agriculture (USDA) civil rights regulations and policies, the USDA, its Agencies, offices, and employees, and institutions participating in or administering USDA programs are prohibited from discriminating based on race, color, national origin, religion, sex, gender identity (including gender expression), sexual orientation, disability, age, marital status, family/parental status, income derived from a public assistance program, political beliefs, or reprisal or retaliation for prior civil rights activity, in any program or activity conducted or funded by USDA (not all bases apply to all programs). Remedies and complaint filing deadlines vary by program or incident.

Persons with disabilities who require alternative means of communication for program information (e.g., Braille, large print, audiotape, American Sign Language, etc.) should contact the responsible Agency or USDA's TARGET Center at (202) 720-2600 (voice and TTY) or contact USDA through the Federal Relay Service at (800) 877-8339. Additionally, program information may be made available in languages other than English.

To file a program discrimination complaint, complete the USDA Program Discrimination Complaint Form, AD-3027, found online at http://www.ascr.usda.gov/complaint-filing-cust.html and at any USDA office or write a letter addressed to USDA and provide in the letter all of the information requested in the form. To request a copy of the complaint form, call (866) 632-9992. Submit your completed form or letter to USDA by: (1) mail: U.S. Department of Agriculture Office of the Assistant Secretary for Civil Rights 1400 Independence Avenue, SW Washington, D.C. 20250-9410; (2) fax: (202) 690-7442; or (3) e-mail: program.intake@usda.gov.

Aerial Map



Boundary Center: 42° 54' 10.4, -97° 28' 32.36

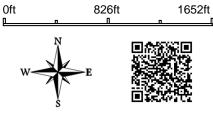
4-93N-56W Yankton County South Dakota

Map

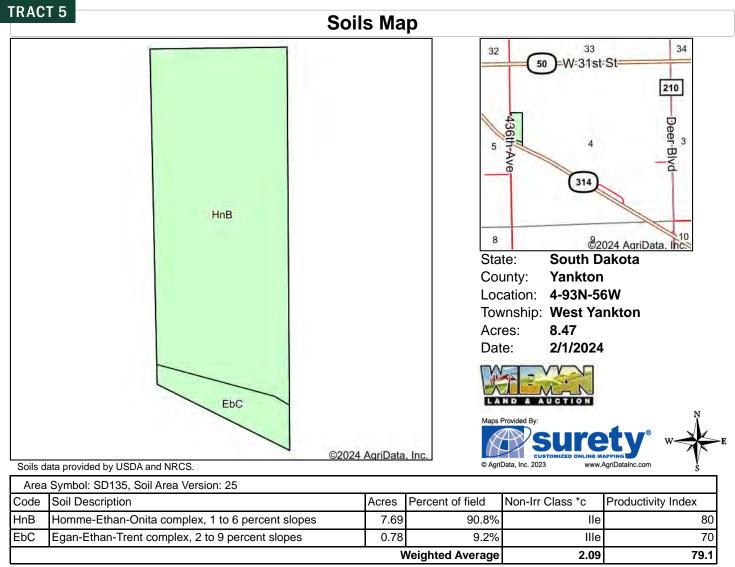
© AgriData, Inc. 2023

www.AgriDataInc.com

Field borders provided by Farm Service Agency as of 5/21/2008.



2/1/2024



*c: Using Capabilities Class Dominant Condition Aggregation Method































14469 ACRES HUTCHINSON & BON HOMME COUNTY LAND



AN

D

8

AUCTIO

"We Sell The Earth And Everything On It!" 800.251.3111 | Marion, SD | WiemanAuction.com Wieman Land & Auction Inc., 44628 SD HWY 44, Marion SD 57043